Camden County Board of Commissioners Regular Meeting January 2, 2024; 7:00 PM Camden Public Library Boardroom 118 Hwy 343 North

Minutes

A Regular Meeting of the Camden County Board of Commissioners was held at 7:00 PM on January 2, 2024 in the boardroom of the Camden Public Library in Camden, North Carolina.

CALL TO ORDER

The meeting was called to order by Chair Ross Munro at 7:00 PM. Also Present: Vice Chair Troy Leary, Commissioners Randy Krainiak, Sissy Aydlett and Tiffney White.

Administration Staff Present: County Manager Erin Burke and Clerk to the Board Karen Davis.

CLOSED SESSION

The planned Closed Session was not needed and therefore cancelled.

INVOCATION & PLEDGE OF ALLEGIANCE

Rev. William Sawyer gave the invocation and the Board led in the Pledge of Allegiance.

ITEM 1. CONSIDERATION OF AGENDA

Motion to approve the agenda as presented.

RESULT: PASSED [5-0]
MOVER: Troy Leary

AYES: Ross Munro, Troy Leary, Randy Krainiak, Tiffney White, Sissy Aydlett

ITEM 2. CONFLICT OF INTEREST DISCLOSURE STATEMENT

Clerk to the Board Karen Davis read the Conflict of Interest Disclosure Statement.

ITEM 3. PUBLIC COMMENTS

Daniel Humphrey – Mr. Humphrey requested an update from the Board in regard to his request during Public Comment at the December 4, 2023 meeting to be issued a permit that will allow him to keep his storage building located at Camden Point that was constructed without the proper permits. He stated that he had received a letter from the County Manager in regard to a flood issue. Mr. Humphrey stated that it was his intent to build the storage building by code, take pictures and then obtain the permit after the COVID pandemic. However, the Planning Department has continued to deny the permit.

Chair Munro recognized County Manager Burke. Mrs. Burke stated that she had received emails that have been shared with Planning Director Amber Curling for her review in regard to the floodplain issues. According to the elevation certificate, it appears to meet base flood elevation. The primary issue is that the building is considered an accessory structure and an accessory structure must have a primary structure on the property and there is no primary structure on the property. Therefore, it does not meet the requirements of the UDO. The properties that Mr. Humphrey referred to at the December meeting have an exemption, the Commercial Fishing Overlay District, that allows those buildings to be placed on the properties. At this time, Mrs. Burke stated that she does not see a method of relief available but that she would consider the information that was sent to her that day and shared with the Planning Director to look for any resolution. Currently she does not see a resolution available.

Dawn Cabanas – Ms. Cabanas addressed the Board on behalf of Mr. Humphrey as she was involved in the process of filing for the building permit, working on site plans, and ordering the storage building. She stated that has been a two to three-year process. The first issue was the building was not wind rated, which was incorrect in that the building was wind rated at a higher level than the county requirement. The second issue was that the UDO was changed from the allowance of an accessory building without a residential structure. However when properties did not perk an ordinance was passed to allow accessory buildings to store fishing and hunting gear. Ms. Cabanas then

stated she was told that that ordinance was changed in 2020. The third issue is a letter stating that the structure is in a flood zone. She stated everything was done by code including elevations, site plans and the involvement of wetland consultants. Elevation is showing that the structure is 4'2" above the requirement. Ms. Cabanas inquired what additional requirements there are to meet the flood code that have not already been done.

Chair Munro confirmed that the wind rated information on the building and the perk information was sent to the County.

William Furr – Mr. Furr of the East Carolina Law Group in Barco, NC addressed the Board on behalf of his client, Mr. Humphrey. Mr. Furr stated that from what he has heard thus far, the flooding concern was addressed by the elevation certificate. He added that there is a house at 113 Blue Heron Road that could potentially be recombined with the property but there is a right-of-way issue for that road. He stated that there is a permit holder on 239 Sailboat Road who obtained a permit in November of 2023. He stated that his client wants to see if there is any avenue that could make this work. Mr. Furr explained that he has records of the construction building and requests any relief possible for his client.

Commissioner Krainiak stated that Mr. Humphrey is a contractor and knows that before any building begins a permit is required. Regardless of anything else taking place, a building permit is required to begin construction.

Ms. Cabanas stated that at the time of construction, it was the height of the COVID pandemic and stated that while it was true that the building was built without the proper permit, it was built by code and it was their intent to obtain the permit after construction. She stated that when they went to obtain the permit, the building was locked. Ms. Cabanas added that Titan Steel Company documented the build and took pictures to include in the documentation. She also stated that there were Planning Department employees that left because of the COVID vaccine. CAMA also signed off on the project. Ms. Cabanas requested that they be fined rather than be forced to take down the building.

Commissioner Aydlett requested that the number of permits processed during that timeframe be researched.

Gary Hanna addressed the board and spoke in favor of a permit being granted to Mr. Humphrey that would allow him to keep the structure.

Michael Hootman – Mr. Hootman spoke in regard to the "orphan" road situation at Sander's Crossing Subdivision and requested that the County assist with this issue. He stated that many people in the area already know about the road conditions, and are under the impression that they are "abandoned" roads due to the developer dissolving his LLC and leaving. However, it has come to light recently looking at documents online that Centex Homes amended and signed the plat for Phase 2 as owner and agreed to maintain the roads until dedication was accepted by NCDOT and the county. Mr. Hootman added that he is aware that the County owns equipment such as backhoes and that no help has been received from the County in that regard. He requested that the County consider bringing a lawsuit against Centex on the residents' behalf.

County Manager Erin Burke responded that the County Attorney would have to be consulted in regard to any potential lawsuits. She added that according to North Carolina General Statutes, counties are prohibited from expending money on roads, which includes paying for roads to be repaired, as well as the use of staff time and county equipment and materials to conduct repairs.

Commissioner Krainiak inquired as to the existence of a homeowner's association in Sanders Crossing and if the association has a 'nest egg' of funds.

Mr. Hootman explained that there is a homeowner's association but the funds are not sufficient to repair the roads. The association is working to save money anywhere possible.

Commissioner Aydlett stated that the Board is very concerned about the situation and has searched for funding to assist with this issue.

Chair Munro added that the state has also been contacted for any possible assistance. He has seen the roads firsthand and stated that it is the Board's desire to come to a resolution. Mr. Munro requested that Mr. Hootman put his remarks in writing so that it can be forwarded to state representatives for any possible assistance.

Ms. Cabanas requested to address the Board an additional time and stated that the roads in Camden Point are also not obtained by the state. She stated that she also wanted to explore recombination efforts for the right-of-way that are on the properties referenced.

ITEM 4. OLD BUSINESS

A. SMWA System Transfer and Purchase Agreement – Erin Burke

Mr. Morrison has been in contact with the attorney for the South Mills Water Association and has been receiving the schedules that were enumerated in the agreement. However, all of them have not yet been received. The SMWA attorney has requested that closing be postponed to the 15th of January. A list of all the current leases has been received. There is no plan currently for the County to continue the leases on the well sites. The lease for the land on which the SMWA office currently sits will need to be negotiated with the Ruritan Club. There are potential opportunities for additional uses for those office spaces.

ITEM 5. NEW BUSINESS

A. Tax Report - Erin Burke

	MONTHLY REPORT OF THE TAX ADMINISTRATOR TO THE CAMDEN COUNTY BOARD OF COMMISSIONERS									
,	OUTSTANDING TAX DELINQUENCIES BY YEAR									
YEAR	REAL PROPERTY	PERSONAL PROPERTY								
2022	141,008.09	10,038.41								
2021	79,158.70	7,503.51								
2020	41,364.11	3,008.57								
2019	22,605.05	1,811.18								
2018	17,512.42	1,078.40								
2017	11,167.13	1,287.30								
2016	6,741.83	1,027.88								
2015	6,123.07	628.26								
2014	7,863.87	967.20								
2013	6,177.80	4,618.93								
TOTAL F	REAL PROPERTY TAX	UNCOLLECTED 339,722.07								
TOTAL F	PERSONAL PROPERT	Y UNCOLLECTED 31,969.64								
TEN YEA	AR PERCENTAGE CO	LECTION RATE 99.58%								
COLLEC	TION FOR 2023 vs	. 2022 5,850.46 vs. 2,080.82								
LAST 3 Y	YEARS PERCENTAGE	COLLECTION RATE								
	2022	98.46%								
	2021	99.10%								
	2020	99.44%								

EFFORTS AT COLLECTION IN THE LAST 30 DAYS ENDING November 2023 BY TAX ADMINISTRATOR

- 56 NUMBER DELINQUENCY NOTICES SENT
- 34 FOLLOWUP REQUESTS FOR PAYMENT SENT
- 3 NUMBER OF WAGE GARNISHMENTS ISSUED
- 3 NUMBER OF BANK GARNISHMENTS ISSUED
- 41 NUMBER OF PERSONAL PHONE CALLS MADE BY TAX ADMINISTRATOR
 TO DELINQUENT TAXPAYER
- 0 NUMBER OF PERSONAL VISITS CONDUCTED (COUNTY OFFICES)
- PAYMENT AGREEMENTS PREPARED UNDER AUTHORITY OF TAX ADMINISTRATOR
- 0 NUMBER OF PAYMENT AGREEMENTS RECOMMENDED TO COUNTY ATTORNEY
- NUMBER OF CASES TURNED OVER TO COUNTY ATTORNEY FOR COLLECTION (I.D. AND STATUS)
- o REQUEST FOR EXECUTION FILES WITH CLERK OF COURTS
- o NUMBER OF JUDGMENTS FILED

30 Largest Unpaid - Real

Roll	Parcel Number	Unpaid Amount	YrsDlq	Taxpayer Name	City	Property Address
R	02-8943-01-17-4388.0000	10,207.44		THOMAS REESE	CAMDEN	301 JAPONICA DR
	03-8971-00-23-2253.0000	9 306 61	2	ABODE OF CAMDEN, INC.	SHILOH	187 C THOMAS POINT R
Ê	02-8934-01-18-8072.0000	9,306.61 7,103.79	2	ARNOLD AND THORNLEY, INC.	CAMDEN	146 158 US W
Ď.	02-8935-02-66-7093.0000	6,753.90	2	B. F. ETHERIDGE HEIRS	CAMDEN	158 US E
ŝ	01-7999-00-62-3898.0000	5,890.92		MICHAEL ASKEW	SOUTH MILLS	257 A OLD SWAMP RD
p p	03-8962-00-05-0472.0000	5,801.13	2 2 2 2 2 2 2	FRANK MCMILLIAN HEIRS	SHILOH	172 NECK RD
D D	02-8943-01-06-9013.0000	5,760.62	2	JEWEL H. DAVENPORT	CAMDEN	WINDY HEIGHTS DR
Ď	02-8934-01-29-4617.0000	5,748.12	2	JAMES B. SEYMOUR ETAL	CAMDEN	112 158 US W
P	03-8943-02-75-4196.0000	5,728.00	2	SHERRILL M PRICE JR	SHILOH	115 COOKS LANDING R
P	01-7989-00-01-1714.0000	5,589.67	10	CHARLES MILLER HEIRS	SOUTH MILLS	HORSESHOE RD
Ŕ	02-8916-00-39-5170.0000	5 319 70	2	DONALD RAY JONES	CONTRACTOR OF THE PARTY OF THE	670 343 HWY N
Ŕ	02-8945-00-41-2060.0000	5,273.51 5,097.20	2	LASELLE ETHERIDGE SR. HEIRS	CAMDEN SHILOH SHILOH CAMDEN SHILOH CAMDEN	168 BUSHELL RD
R	03-9809-00-23-4988.0000	5.097.20	2	WANDA H WELLS	SHILOH	104 HIGH RD
ਲੇ	03-8973-00-53-0748.0000	5,096.48	2	MORRIS L. KIGHT III	SHILOH	142 STANLEY LN
Ŕ	02-8954-00-43-8538.0000	4,941.32	2	BILLY ROSS FEREBEE	CAMDEN	237 PALMER RD
Ŕ	03-9809-00-24-8236.0000	4,655.29	2	GENE W IRBY	SHILOH	503 SAILBOAT RD
Ř	03-8961-00-68-3593.0000	4,381.87	2	EDWARD LANE MOORE	SHILOH	169 RAYMONS CREEK R
R	02-8934-04-72-0416.0000	4,155.76	2	PAULINE JETTE	CAMDEN	238 COUNTRY CLUB RD
R	03-8972-00-44-8500.0000	4,137.94	2	ABODE OF CAMDEN INC.		343 HWY S
R	02-8935-04-63-0820.0000	3,990.30	1	BELCROSS PROPERTIES, LLC	CAMDEN	197 158 US E
R	03-8990-00-17-3935.0000	3,352.06	2	KARL L ADCOCK	SHILOH	100 CATALAN DR
R	03-8971-00-54-7373.0000	3,352.06 3,307.86	2	DWAYNE HARRIS	SHILOH	125 ONE MILL RD
R	01-7090-00-64-6040.0000	3,295.22	1	LINTON RIDDICK	SOUTH MILLS	129 LILLY RD
R	01-7090-00-92-5561.0000	3,244.45	2222222122122	MAINSTAY CONSTRUCTION, INC	SOUTH MILLS	GENERALS WAY
R	02-8936-00-23-4750.0000	3,233.58	2	AARON DARNELL CHAMBLEE ET AL	CAMDEN	LAMBS RD
R	02-8943-01-47-1120.0000	3,129.77	4	EMILY FORBES CRAIN	CAMDEN	104 C ST
,,,,,,,,,,,,,,,,,,,,,,,,,,,,,,,,,,,,,,	02-8934-03-31-9750.0000	3,128.92	1 1 2	CAROLYN MCDANIEL	CAMDEN	195 COUNTRY CLUB RD
R	01-7080-00-26-2396.0000	3,092.07	1	CHRISTOPHER A. KINDER	SOUTH MILLS	136 DOCK LANDING LP
R R	03-8965-00-37-4242.0000	3,077.96 3,000.00	2	DORA EVANS FORBES NORMAN L. PHELPS, JR.	SHILOH SOUTH MILLS	352 SANDY HOOK RD 426 OLD SWAMP RD

30 Oldest Unpaid - Real

Roll	Parcel Number	YrsDlq	Unpaid Amount	Taxpayer Name	City	Property Address
P	01-7989-00-01-1714.0000	10	5,589.67 3,077.96 2,988.80 2,613.78 2,245.98 2,233.18 2,022.09 2,014.88 1,943.65 1,862.04	CHARLES MILLER HEIRS	SOUTH MILLS	HORSESHOE RD
P	03-8965-00-37-4242.0000	10	3 077 96	CHARLES MILLER HELKS DORA EVANS FORBES CECIL BARNARD HEIRS WALTER TURNER HEIRS SEAMARK INC. AUDREY TILLETT LEAH BARCO THOMAS L. BROTHERS HEIRS	SHILOH SHILOH SOUTH MILLS SHILOH SHILOH	352 SANDY HOOK RD
p	03-8962-00-04-9097.0000	10	2 988 80	CECTL BARNARD HEIRS	SHILOH	NECK RD
P	01-7999-00-95-3587.0000	10	2,613.78	WALTER TURNER HEIRS	SOUTH MILLS	CAROLINA RD
R	03-8899-00-45-2682.0000	10	2.245.98	SEAMARK INC.	SHILOH	HOLLY RD
Ř	03-8952-00-95-8737.0000	10	2.233.18	AUDREY TILLETT	SHILOH	171 NECK RD
Ŕ	01-7999-00-32-3510.0000	1.0	2.022.09	LEAH BARCO	SOUTH MILLS	195 BUNKER HILL RD
Ŕ	01-7988-00-91-0179.0001	10	2.014.88	THOMAS L. BROTHERS HEIRS	SOUTH MILLS	
R	01-7999-00-12-8596.0000	īŏ	1.943.65		SOUTH MILLS	165 BUNKER HILL RD
Ř	03-8943-04-93-8214.0000	10	1.862.04	L. P. JORDAN HEIRS CLARENCE D. TURNER JR.	SHILOH SOUTH MILLS	108 CAMDEN AVE
Ŕ	01-7091-00-64-6569.0000	1.0	1.814.42	CLARENCE D. TURNER JR.	SOUTH MILLS	STINGY LN
Ř	02-8926-00-13~6839.0000	10	1,407.85 1,202.28	NORTHEASTERN COMMUNITY		123 TRAFTON RD 227 SLEEPY HOLLOW RD 113 BOURBON ST 117 GRIFFIN RD
R	02-8935-01-07-0916.0000	10	1,202.28	ROSETTA MERCER INGRAM	CAMDEN CAMDEN CAMDEN	227 SLEEPY HOLLOW RD
R	02-8936-00-24-7426.0000	10	948.81	BERNICE PUGH	CAMDEN	113 BOURBON ST
R	01-7090-00-60-5052.0000	10	840.78	BERNICE PUGH JOE GRIFFIN HEIRS EMMA BRITE HEIRS DORIS EASON CHRISTINE RIDDICK SANDERS PROSENTA OF CAMDEN CO	SOUTH MILLS	117 GRIFFIN RD
R	01-7989-04-60-1568.0000	10	806.07	EMMA BRITE HEIRS	SOUTH MILLS	116 BLOODFIELD RD
R	01-7989-04-90-0938.0000	10	791.77	DORIS EASON	SOUTH MILLS	1352 343 HWY N
R	01-7989-04-60-1954.0000	10	786.75	CHRISTINE RIDDICK	SOUTH MILLS	105 BLOODFIELD RD 117 OTTERS PL
R	01-7080-00-62-1977.0000	10				117 OTTERS PL
R	02-8955-00-13-7846.0000	10	592.37	MARIE MERCER	CAMDEN	IVY NECK RD
R	03-9809-00-33-4725.0000	10	441.32	DENNIS CREASY	SHILOH	SAILBOAT RD
R	03-8980-00-61-1968.0000	10	417.12	WILLIAMSBURG VACATION	SHILOH	CAMDEN POINT RD
R	03-9809-00-53-4358.0000	10	406.96	WILLIAMSBURG VACATION WILLIAM G. YATES PETER BUTSAVAGE OCTAVIA COPELAND HEIRS	CAMDEN SHILOH SHILOH SHILOH	SAILBOAT RD
R	03-8899-00-36-1568.0000	10	367.55	PETER BUTSAVAGE	SHILOH	HIBISCUS RD
R	03-8962-00-55-5300.0000	10	310.71 307.16 306.72	OCTAVIA COPELAND HEIRS	SHILOH	457 NECK RD
R	01-7090-00-95-5262.0000	10	307.16	JOHN F. SAWYER HEIRS	SOUTH MILLS	OLD SWAMP RD
R	03-9809-00-54-8280.0000	10	306.72	RODNEY STEVEN SPIVEY &	SHILOH	SAILBOAT RD
R R R R R R R R R R R R R R R R R R R	03-8980-00-84-0931.0000	110000000000000000000000000000000000000	293.76	CARL TEUSCHER	SHILOH SHILOH	218 BROAD CREEK RD
R	03-9809-00-66-0120.0000	10	262.25	RANDELL CRIDER	SHILOH	SAILBOAT RD
R	03-9809-00-45-1097.0000	10	206.42	MICHAEL OBER	SHILOH	CENTERPOINT RD

30 Largest Unpaid - Personal

30 Oldest Unpaid - Personal

Roll	Parcel Number	YrsDlq	Unpaid Amount	Taxpayer Name	City	Property Address
P	0001072	1.0	520 66	JOHN BUNDY JOHN MATTHEW CARTE THIEN VAN NGUYEN LESLIE ETHERIDGE JR JEFFREY EDWIN DAVIS JAMI ELIZABETH VANHORN THOMAS E THOMAS HEIN MERSHA GALDLIOMETRICS, INC. MARSHA GALDLIOMETRICS, INC. MARSHA GALDLIOMETRICS, INC. MARSHA GALDLIOMETRICS, INC. MARSHA ELIZABELL ANDIA HERNANDER WELLS MICHAEL WILLIAM MAINELLO WILLIAM MICHAEL STONE	SHILOH	105 AARON DR
	0001709	- 6	520.66 947.26	TOWN MATTHEW CAPTE	CAMDEN	105 AARON DR 150 158 HWYER DR 1431 558 HWYER DR 4431 158 US W 612 MAIN ST 150 158 HWY W 330 158 HWY E 276 BELCROSS RD 123 DOCK LANDING LOOP 233 SLEEPY HOLLOW RD
P P P	0001703	ö	E43 81	THIEN VAN NCHVEN	SHILOH	133 EDGEWATER DR
ñ	0000738	č	226.05	TECTTE ETHERTICE TO	CAMDEN	431 158 IIS W
. F	0000738	8	543.81 226.96 216.33	TEEFDEV POWIN DAVIS	CAMDEN	431 158 US W
5	0001106	8	210.33	TAMT WITZABETH VANHORN	SOUTH MILLS	612 MAIN ST
- E	0001694		200.27 128.34	TUOMAC D TUOMAC UPIDO	CAMDEN	612 MAIN ST 150 158 HWY W 330 158 HWY E 276 BELCROSS RD 122 DOCK LANDING LOOP 239 SLEEPY HOLLOW RD
ñ	0000295	ž	1 126 07	UPNIDED ON AUDIOMPTOTOS TWO	CAMDEN	330 158 HWY E
5	0000293	4	1,126.07 134.40	MADOUA CATI BOGITES	CAMDEN	276 BELCROSS RD
Ď	0002921	4	120.68	CAMARIA MAE BIAIN	SOUTH MILLS	122 DOCK LANDING LOOP
F	0000945	<i>ź</i>	294.86	DAMONA D TAZEMETT	CAMDEN	239 STREET HOLLOW RD
Ę	0000945	,	221.37	WANDA UDDNANDEZ WELLC	CHIDDI	104 HIGH RD
ž	0002968	6	202 44	MICUARI WILLIAM MAINELLO	SOUTH MILLS	104 HIGH RD 237 KEETER BARN RD 130 MILL DAM RD S
Ę	0002366	٥	202.44 136.45 125.28	MICHAEL WILDIAM PAINED	CAMPEN	130 MILL DAM PD S
Ę	0001150 0001689	6	136.45	MILLIAM MICHAEL SIONE	COMPE MILLS	107 ROBIN DR
ž.	0001689	2	125.20	MICHAEL WAINE MIERS	SUTTON MILES	204 POND PD
ž	0002902	5	281.09 213.49 100.25	STEPHANIE AUSMAN	SUTTOU	431 159 HQV W
Ę	0001512	5	213.49	JOHN WESLEI BURGESS, JR.	CAMDEN	346 343 HMA 6
Ŧ	0002942	5	100.25	JAMES P. VASILOPOULOS	CAMDEN	204 POND RD 431 158 USY W 346 343 HWY S 431 158 US W 224 NORTH RIVER RD
₹	0003513	4	449.27	JULIE PORTER	CAMDEN	224 NORTH RIVER RD
P	0003415	4	302.75	IVY MIRANDA BOGUES	CAMDEN	186 B BUSHELL RD
₽	0003075	4	262.38	PATRICK WAYNE BAUM	CAMDEN	100 D DUSTELL KD
₽	0003414	4	199.71	EDWARD A. BILL	CAMDEN	109 JUNIPER DR
₽	0003096	4	191.26	DANIEL ELWOOD BRIGHT	CAMDEN	152 158 US W 109 JUNIPER DR 206 MAIN ST 121 BEECH TREE DR
P	0002978	4	177.22	JONATHAN LEWIS PUGH	SOUTH MILLS	121 BEECH TREE DR
₽	0003035	4	173.24	ROBERT HENRY LEE	SHILOH	121 BEECH TREE DR
P	0003487	4	171.51	MICHAEL RONALD MAYO II	CAMDEN	146 BELCROSS RD 100 BROAD CREEK RD
P	0003495	4	147.34	ALY MOHAMAD	SHILOH	100 BROAD CREEK RD
P	0003378	4	108.36	JAMES KELLEY WIGFIELD	CAMDEN	441 158 US E 106 BINGHAM RD
P	0001721	3	100.25 449.27 302.75 262.38 199.71 191.26 177.22 173.24 171.51 147.34 108.36	MICHAEL WILLIAM MAINELLO WILLIAM MICHAEL STONE MICHAEL WAYNE MYERS STEPHANIE AUSWAN JOHN WESLEY BURGESS, JR. JAMES POURR JOHN WESLEY BURGESS, JR. JAMES POURR JOHN BOURS PATRICK MAYNE BAUM EDWARD A. BILL DANIEL ELWOOD BRIGHT JONATHAN LEWIS PUGH ROBERT HENRY LEE MICHAEL RONALD MAYO II ALM MORRAEL JOHN KEYLEY JOHN KRYDE WIGFIELD JOHN KRYDEN JOHN MAYOR WIGFIELD GOBERT JUSSE-ALDERMAN HUDGINS	SOUTH MILLS	106 BINGHAM RD
P	0003192	3	583.73	ROBERT JESSE-ALDERMAN HUDGINS	CAMDEN	409 343 HWY N
	Parcel Number 001072 0010703 0010703 0001046 0000738 0001106 0000790 000295 0000770 000295 000348 0001689 0001689 0001512 0001512 0001512 0001512 0002942 0001513 0002942 0003415 0003466 0003467 0003475 0003475 00034875 0003487 00034875 0003487					

Motion to approve the tax report as presented.

RESULT: PASSED [5-0]
MOVER: Tiffney White

AYES: Ross Munro, Troy Leary, Randy Krainiak, Tiffney White, Sissy Aydlett

B. Resolution of Salaries & Compensation - Erin Burke

There are boards outside of the county that request appointees which are not included in the current resolution as they are not specific Camden County Boards. It is requested that the Board consider amending the Resolution of Camden County Salaries & Compensation to include County appointees serving on advisory boards not currently included and receiving compensation.

Motion to amend the Resolution of Salaries & Compensation to include county appointees serving on advisory boards not currently included and receiving compensation in the amount of \$30 per meeting plus mileage.

RESULT: PASSED [5-0]
MOVER: Ross Munro

AYES: Ross Munro, Troy Leary, Randy Krainiak, Tiffney White, Sissy Aydlett

ITEM 6. BOARD APPOINTMENTS

- A. Community Advisory Committee Appointment of Melissa MacKay
- B. Regional Advisory Council Reappointment of Laura Jolley and Gwen Wescott

Motion to approve the board appointments as presented.

RESULT: PASSED [5-0]
MOVER: Ross Munro

AYES: Ross Munro, Troy Leary, Randy Krainiak, Tiffney White, Sissy Aydlett

C. Commissioner Advisory Board Appointments – As reviewed and assigned by the Chair; no changes for 2024.

Advisor	ry Boards w/ Required	d Commissioner App	<u>pointments</u>	
ADVISORY BOARD	CURRENT APPOINTMENT	MEETING SCHEDULE	TIME	LOCATION
911 Central Communications	Sissy Aydlett	Bimonthly	6 PM	Public Safety Bldg. (EC)
*Albemarle Commission Board of Delegates	Tiffney White Sissy Aydlett (alt.)	Monthly	6 PM	Albemarle Commission (Hertford)
Albemarle District Jail	Ross Munro	Monthly	2 PM	Public Safety Bldg. (EC)
Albemarle Regional Health Board	Sissy Aydlett	Monthly	6 PM (meal)	ARHS (EC)
Albemarle Rural Conservation & Dev. Council	Troy Leary	Twice annually	Evening	Agriculture Bldg. (Edenton)
Albemarle Rural Planning Organization	Ross Munro Troy Leary (alt.)	Quarterly	TBD	TBD
Camden Economic Development Commission	Randy Krainiak	As needed	3:00 PM	Camden Library
Chamber of Commerce (Elizabeth City)	Ross Munro	Monthly	9 AM	TBD
Dismal Swamp Park Advisory Committee	Tiffney White	Quarterly	TBD	TBD
Home & Community Block Grant	Randy Krainiak	Annually	TBD	Albemarle Commission
Juvenile Crime Prevention Council	Randy Krainiak	6 meetings annually	11 AM – 12 PM	Camden Library
Library Board of Trustees	Ross Munro	Quarterly	5:15 PM	Camden Library
*Northeastern Workforce Dev. Consortium	Tiffney White	Twice annually	5:30 PM	Albemarle Commission
Northern Regional Advisory Board – Trillium	Sissy Aydlett	Bimonthly	4:00 – 6:00 PM	Trillium Health Resources (Ahoskie)
Parks & Recreation Advisory Board	Troy Leary	Quarterly	5:30 PM	Camden Center for Active Adults

Pasquotank-Camden EMS Board (2 reps)	Tiffney White Sissy Aydlett	Quarterly	2:00 PM	Public Safety Building (EC)
Public Safety Organization	Troy Leary	Bimonthly	6:30 PM (meal) 7:00 PM	Rotation - TBD
Senior Advisory Board	Tiffney White	Quarterly	5:15 PM	Camden Center for Active Adults
Social Services Board	Randy Krainiak	Monthly	5:00 PM	Camden Library
SPCA Advisory Board	Troy Leary	Monthly	5:30 PM	TBD
Tourism Development Authority	Ross Munro	Quarterly	9:30 AM	Camden Library

^{*}Most counties appoint the same Commissioner to both the Albemarle Commission Board and the Northeastern Workforce Development Consortium in that when the Northeastern Workforce Development Consortium meets it's usually immediately prior to the Albemarle Commission Board of Delegates meeting.

South Camden Water & Sewer District Board of Directors

Chair Munro recessed the Board of Commissioners and called to order the South Camden Water & Sewer District Board of Directors Meeting.

Public Comments - None

Consideration of the Agenda

Motion to approve the agenda as presented.

RESULT: PASSED [5-0]
MOVER: Tiffney White

AYES: Tiffney White, Ross Munro, Randy Krainiak, Troy Leary, Sissy Aydlett

New Business

A. Monthly Report – Chuck Jones

	Sc	outh Camden Wa	ter & Se	wer Board				
	Mo	onthly Work Orde	er Statist	ics Report				
		Period: Oc	tober 20	23				
	Submitted Work Complete Orders Orde			Percentage Completed	Status of Uncompleted Work Orders			
Water/Distribution	206	200	5	100%	0			
Sewer/Collection	1	1		100%	0			
Water line locates Sewer line locates			47 9					
Water & Sewer local	es same ticke	at		13				
Hydrants tested	oo oamo nom			0				
New services install	ed			1				
Vater Treatment								
Total water treated			17 078 460 gallons					
Daily average			569 282 gallons per day (73% of capacity)					
Current capacity			720 000 gallons per day					
Vaste Water Treatme	ent							
Facility		Gallons per day		Permitted Capaci	ly			
South Mills WWTP		13 482 gallons		100 000 gallons p	er day (13% Capacity			
Courthouse Area W	WTP	23 622 gallons	per day	50 000 gallons p	er day (47% Capacity			

Month	Monthly Total	Average Daily Use
January 2023	14,795,679	.477,280
February 2023	12,740,740	.455,026
March 2023	14,196,970	.457,967
April 2023	15,392,856	.513,095
May 2023	16,904,868	.545,318
June 2023	16,369,481	.545,649
July 2023	17,157,000	.553,452
August 2023	19,923,228	.642,685
September 2023	17,403,336	.580,111
October 2023	16,221,852	.523,286
November 2023	17,078,460	.569,282
December 2023		
Yearly Totals		

D-t-	tere	E-I-			00000	3 SMWA US		***				
Date 1	Jan 146,000	Feb 114,000	Mar	Apr	May	Jun	Jul 105,000	Aug	Sep	Oct	Nov	Dec
(1327)			127,500		143,100	163,900	195,200	207,400	186,067		211,300	
2	144,000	45,000	130,400	440.400	136,800	165,167	195,200	229,300	186,067	198,500	168,300	
3	166,000	153,334	146,000	142,400	121,200	165,167	160,600	256,600	186,067	196,500	188,434	
4	122,400	153,333	146,000	150,600	130,000	165,166	160,600	227,100	278,600	189,500	188,433	
5	141,000	153,333	146,000	118,800	130,000	173,900	150,300	227,100	232,000	177,300	188,433	
6	140,334	176,800	145,000	149,900	130,000	173,800	153,600	227,100	249,000	220,567	195,500	
7	140,333	178,200	133,000	160,967	130,000	152,000	162,067	207,800	212,200	220,567	189,800	
8	140,333	132,900	123,000	160,967	156,300	146,000	162,067	186,800	212,067	220,567	168,500	
9	142,000	118,000	131,000	160,967	187,900	207,600	162,067	200,200	212,067	194,600	200,800	
10	133,000	131,134	144,334	114,300	163,400	207,600	156,400	225,200	212,067	188,200	188,167	
11	128,000	131,133	144,333	123,500	156,800	207,600	160,000	233,000	200,000	168,600	188,167	
12	124,000	131,133	144,333	182,400	187,934	160,200	163,300	233,000	190,900	182,700	188,167	
13	143,000	81,100	127,600	172,800	187,933	157,800	167,900	233,000	180,700		184,000	
14	143,000	117,500	143,500	173,534	187,933	172,200	216,234	276,800	185,800		183,500	
15	143,000	124,800	124,600	173,533	161,000	158,000	216,233	195,800			182,000	
16	149,000	125,800	112,400	173,533	146,500	184,667	216,233	215,800		218,800	178,200	
17	124,800	143,967	148,600	46,300	164,300	184,667	180,500	194,900		150,900	205,034	
18	132,100	143,967	148,600	162,700	129,900	184,667	163,700	233,267	190,100	181,300	205,033	
19	137,200	143,966	148,600	163,300	129,900	159,300	185,900	233,267	203,400	192,200	205,033	
20	134,634	124,900	133,400	164,800	129,900	151,500	188,800	233,267	196,100	200,234	212,600	
21	134,633	133,700	146,800	171,400	129,900	171,816	230,400	205,800	166,300	200,233	212,600	
22	134,633	180,000	149,500	171,400	173,000	134,000	230,400	309,800	207,167	200,233	238,600	
23	139,400	104,450	117,500	171,400	149,200	163,433	230,400	203,800	207,167	176,800	255,000	
24	88,400	104,450	155,634	138,200	177,000	163,433	173,700	204,800	207,167	178,800	172,733	
25	165,000	104,450	155,633	222,200	149,000	163,433	210,700	248,200	178,700	199,300	172,733	
26	94,000	104,450	155,633	134,700	143,467	170,700	211,200	248,200	217,200	186,000	172,733	
27	150,800	137,100	134,500	143,000	143,467	165,600	221,600	248,199	178,900	208,567	184,100	
28	150,800	116,000	135,200	106,967	143,466	139,300	263,567	222,900	153,800	208,566	186,100	
29	150,800		123,800	106,966	221,300	158,700	263,567	225,500	167,654	208,566	176,400	
30	175,900		125,600	106,966	136,600		263,567	244,300	167,653	180,400	181,700	
31	69,800		123,000	,			,	189,700	,			
								200,700				
TOTAL	4,228,300	3,608,900		4,168,500		4,871,316	5,816,002	7,027,900	5,364,910	5,048,500	5,772,100	
verage	136,397	128,889	137,774	148,875	152,573	167,976	193,867	226,706	198,700	194,173	192,403	
laximum	175,900	180,000	155,634	222,200	221,300	207,600	263,567	309,800	278,600	220,567	255,000	

				SOL	JTH CAMDEN V	NATER & SEW	ER DISTRICT N	MONTHLY W	ATER REPORT				
nonth	active	work	locates	new	gallons	tap fees	total	gallons	sewer	sewer	gallons	sewer	sewer
	meters	orders		serv	sold		collected	sold	collected	cust	sold	collected	cust
					meters			meters	Core	Core	meters	S. Mills	S. Mills
					water			sewer			sewer		
								Core			S. Mills		
							2021						
lanuary	2,229	102	107	1	14,409,048	\$8,000.00	\$129,184.92	527,020	\$7,987.76		54 291,760	\$3,098.79	
February	2,232	87	108	3	12,472,543	\$28,000.00	\$160,585.13	551,050	\$8,593.99		54 228,970	\$3,738.52	
March	2,240	86	152	1	12,047,251	\$12,000.00	\$150,411.28	503,510	\$8,656.06		54 208,440	\$3,597.83	
April	2,251	65	139	5	14,759,968	\$66,833.00	\$192,635.30	565,960	\$9,257.62		54 201,240	\$3,348.69	
May	2,256	88	115	2	15,271,509	\$4,000.00	\$141.268.11	617,470	\$9,195.13		54 322,120	\$3,572.33	
lune	2,261	101	92	2	15,376,790	\$4,000.00	\$153,214.83	523,050	\$9,215.37		54 261,700	\$3,274.74	
July	2,272	87	104	0	14,246,240	\$98,967.00	\$243,922.11	500,330	\$9,368.09		54 236,290	\$3,936.63	
August	2,276	89	125	4	17,838,990	\$4,000.00	\$139,706.73	531,930	\$7,445.29		54 455,480	\$4,238.87	
September	2,283	120	92	3	13,813,320	\$16,000.00	\$174,303.27	619,170	\$7,978.48		54 418,660	\$3,268.90	
October	2,287	95	81	0	14,815,201	\$0.00	\$127,114.75	1,196,860	\$9,904.44		54 315,360	\$3,746.87	
November	2,293	72	39	2	13,763,517	\$3,500.00	\$145,643.68	770,130	\$16,643.68		54 264,430	\$6,370.61	
December	2,298	86	58	0	13,930,906	\$0.00	\$145,160.49	761,500	\$12,600.22		54 286,870	\$4,002.82	
							2022						
lanuary	2,298	90	108	0	13,739,659	\$4,000.00	\$136,306.83	555,880	\$11,704.03		55 244,676	\$3,781.90	
February	2,299	108	82	0	12,108,415	\$2,500.00	\$135,512.42	589,080	\$9,851.08		55 234,674	\$3,980.47	
March	2,275	90	77	1	12,047,251	\$65,667.00	\$194,073.56	503,510	\$7,234.28		54 237,641	\$3,557.94	
April	2,320	82	91	5	22,574,098	\$8,000.00	\$117,609.55	716,960	\$10,988.75		54 257,949	\$3,588.01	
May	2,328	95	71	1	13,617,980	\$16,000.00	\$160,306.33	674,480	\$13,045.03		54 269,770	\$3,335.55	
lune	2,334	126	91	2	16,466,975	\$35,700.00	\$166,905.67	624,410	\$8,810.69		56 267,930	\$3,404.49	
July	2,339	121	97	1	16,136,579	\$500.00	\$142,712.18	542,530	\$11,113.40		56 253,630	\$3,135.85	
August	2.345	129	50	1	14,628,312	\$4,300.00	\$155,258.49	523,100	\$8,497.51		56 280,139	\$4,187.02	
Sept	2,346	96	96	0	15,285,732	\$8,000.00	\$149,488.63	2,346	\$8,986.17		56 293,411	\$3,618.25	
Oct	2,349	84	125	1	14,538,209	\$16,300.00	\$159,619.57	738,250	\$10,157.62		56 312,640		
Nov	2,351	76	89	2	13,309,510	\$12,200.00	\$154,779.18	777,510	\$10,759.43		56 282,225		
Dec	2,354	86	78	0	12,132,198	\$300.00	\$144,828.03	723,210	\$14,333.64		56 273,925		
							2023					. , ,	
lanuary	2,352	87	124	0	24,185,560	\$77,001.00	\$207,841.11	625,700	\$11,788.69		56 356,585	\$3,805.19	
Feb	2,362	73	83	3		\$16,300.00			\$8,371.22		57 189,330	\$4,049.99	
March	2,365	74	95	4		\$13,967.00	\$152,264.00	669,430	\$12,870.57		58 178,400	\$4,262.81	
April	2,372	80	74	2		\$16,200.00		823,450	\$11,612.19		58 305,060	\$3,368.05	
May	2,375	89	204	2		\$14,467.00	\$158,428.61	606,290	\$11,070.58		60 217,790	\$2,669.83	
lune	2,381	90	24	1		\$28,100.00		689,200	\$11,199.22		60 234,090	\$3,817.58	
luly	2,390	65	74	0			\$185,382.89	621,528	\$10,979.56		59 269,370	\$3,636.70	
August	2,392	57	111	1	18,177,536		\$144,487.45	632,482	\$9,869.06		61 279,490		
Sept	2,398	63	53	1	26,509,735	\$8,000.00	\$156,868.21	811,834	\$10,510.54		61 273,090		
Oct	2,397	130	56			\$0.00	\$166,859.48	189,613	\$14,027.26		60 315,820	\$3,828.18	
Nov	2,397	206	69			\$42,500.00	\$173,217.73	1,330,357	\$6,759.66		61 261,025	\$3,658.54	

			T	MONTHLY WA	TERSIAIISI	T TEFORT		T			
Date	Work Orders Submitted	Percentage Complete	Uncompleted	Water / Distribution	Sewer Collection	Water Locates	Sewer Locates	Water / Sewer Locate	Hydrant Flow Test	New Svc Installed	
2021											
Sept	120	100%	0%	119	1	77	15	0	0	3	
Oct	95	100%	0%	93	0	64	15	2	0	0	
Nov	72	100%	0%	72	0	37	0	2	0	2	
Dec	86	100%	0%	85	1	43	8	7	0	0	
				- *	2022	2					
Jan	90	100%	0%	89	1	96	6	6	0	0	
Feb	108	100%	0%	108	0	73	5	4	0	0	
March	90	100%	0%	89	1	64	7	6	0	1	
April	82	100%	0%	81	1	74	13	4	0	5	
May	95	100%	0%	94	1	58	11	2	0	1	
June	127	100%	0%	126	1	87	8	4	0	2	
July	121	100%	0%	120	1	73	13	11	0	1	
August	129	100%	0%	128	1	39	6	5	3	1	
Sept	96	100%	0%	95	1	82	10	4	8	0	
Oct	84	100%	0%	84	0	110	8	7	5	1	
Nov	76	100%	0%	76	0	76	5	8	6	2	
Dec	86	100%	0%	86	0	73	1	4	5	0	
					2023	3					
Jan	87	100%	0%	87	0	106	12	6	0	0	
Feb	73	100%	0%	72	1	59	7	17	0	3	
March	74	100%	0%	74	0	92	1	2	5	4	
April	80	100%	0%	80	0	68	2	2	0	2	
May	89	100%	0%	88	1	204	3	7	0	2	
June	90	100%	0%	87	3	20	1	3	0	1	
July	65	100%	0%	64	1	54	3	17	0	0	
August	57	100%	0%	57	0	91	10	10	0	0	
Sept	63	100%	0%	62	1	5	1	47	0	1	
Oct	130	100%	0%	129	1	46	7	3	0	2	
Nov	207	100%	0%	206	1	47	9	13	0	1	

Commissioner White inquired as to the status of the fire hydrant testing.

Mr. Jones indicated that the department is somewhat behind but should get caught up in the near future.

Commissioner Krainiak inquired as to the party responsible for keeping the grass trimmed around fire hydrants.

Mr. Jones responded that it is the County's responsibility and there is now an updated map that indicates hydrant locations.

Motion to approve the monthly report as presented.

RESULT:	PASSED [5-0]
MOVER:	Troy Leary

AYES: Ross Munro, Troy Leary, Randy Krainiak, Sissy Aydlett, Tiffney White

Motion to adjourn South Camden Water & Sewer Board of Directors.

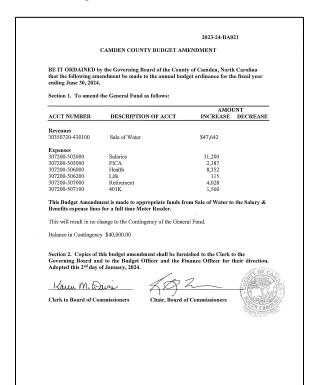
RESULT: PASSED [5-0]
MOVER: Ross Munro

AYES: Ross Munro, Troy Leary, Randy Krainiak, Sissy Aydlett, Tiffney White

Chairman Munro adjourned the South Camden Water & Sewer Board of Directors and reconvened the Board of Commissioners.

ITEM 7. CONSENT AGENDA

- A. BOC Meeting Minutes
 - November 28, 2023
 - December 4, 2023
- B. Budget Amendment



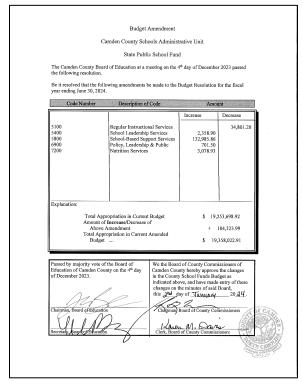
C. Pickups, Releases & Refunds

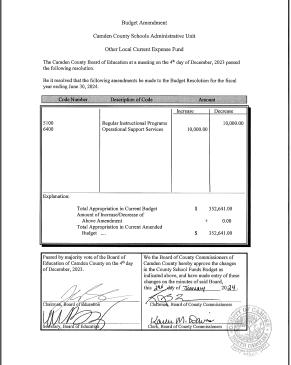
NAME	REASON	NO.
Jonathan Frederick Worthington	Turned in Plates - Refund	Pick-up/23574
	\$120.47	52965874
Morrissey Property Services	Turned in Plates - Refund	Pick-up/23571
	\$170.20	53874759
John C. & Dawn B. Eskins		
John C. & Dawn B. Eskins	Value adjustment - Refund \$113.98	Pick-up/23572 R-165986-2023
	¥110.00	1100000-2020
Christopher Dale Martin	Turned in Plates - Refund	Pick-up/23578
	\$153.70	69680300
Abner Wayne Staples LE	Correction removed by REVAL	Biok 111/23577
Abnel Wayne Staples LL	\$294.08	Pick-up/23577 R-167493-2023
	¥234.00	101493-2023
	Turned in Plates - Refund	Pick-up/23581
Down River Farms, Inc.		

D. Refunds Over \$100

ACS Tax System 12/15/23 9:26		REFUNDS OVER \$100.00 to be Issued by Finance Office	CAMDEN COUNTY	Page 1
	Remit To: COOPER,MICHAEL 129 BOUREON ST CAMDEN NC 27921	Reference: 2023 R 02-8936-00-25-8274,0000 OVERPAYMENT R163467/2023	Drawer/Transaction Info: D 20231213 2 277209	
113.98	ESKINS, JOHN C. 147 LAUREN LANE CAMDEN NC 27921	2023 R 03-8953-03-20-9907.0000 VALUE CHANGE R165986/2023	0 20231215 99 277310	
4,600.33	KIRK-OLD SOUTH MILLS 417 CARATOKE HIGHWAY MOYOCK NC 27958	2023 R 01-7989-03-34-9048.0000 TRANSFERRED INCORRECTLY	0 20231019 1 277161	
285.25	OLD MILL FARM OF CAMDEN LLC 166 CONNOR FARM RD SOUTH MILLS NC 27976	2023 P 0004082 PASQUOTANK SENT FOR US TO BILL	20231206 1 276941 L	
1,716.00	POWELL FAMILY HOLDINGS, LLC P.O. BOX 68 SOUTH MILLS NC 27976	2023 R 01-7070-00-81-8330.0000 overpayment	0 20231215 1 277300	
6,908.86	Total Refunds		***	
Submitted	by Roc S. Code Lisa S. Anderson, Tax	Administrator Camden Co	Date 12-18-23	
Approved [en County Roard of Commi	Date 1-2-24	

E. School Budget Amendments





F. Tax Collection Report

Day	Amount	Amount	NOVEMBER 2023 Name of Account	Deposits	Simplify - 23	PSN - 6
	\$	\$	s	\$	s	s
1	19,496.97			19,496.97		
2	87,155.24			87,155.24		
	12,616.08			12,616.08		
3	391,660.71		Refund - \$2,895.51	391,660.71		
	9,811.34			9,811.34		
	8,080.00				8,080.00	
	1,654.37					1,654.
6	33,780.54		Refund -\$1.10	33,780.54		
	211,125.75			211,125.75		
7	29,086.13			29,086.13		
8	18,471.20			18,471.20		
	1,399,582.89		Refund - \$207.46	1,399,582.89		
9	25,964.07			25,964.07		
	601,248.87		Refund - \$50.00	601,248.87		
13	4,466.99		PSN - Refund - \$0.67			4,466.
	6,803.00				6,803.00	
	71,555.46		Refund - \$0.93/Short - \$10.00	71,555.46		
14	22,369.29			22,369.29		
15	17,434.51		Refund - \$1.00	17,434.51		
	1,051,273.07		Refund - \$6,779.87	1,051,273.07		
16	17,142.30			17,142.30		
17	23,733.48			23,733.48		
	576,307.83		Refund -\$7,593.48	576,307.83		
19	29,000.45				29,000.45	
	4,548.78		PSN -Refund - \$36.65			4,548.
20	111,309.61			111,309.61		
21	24,102.90			24,102.90		
22	23,325,24			23,325.24		
27	108,163.70		Refund - \$957.68	108,163.70		
	404,927.85			404,927.85		
	4,791.32				4,791.32	
28	10,363.97					10,363.
	18,905.72			18,905.72		
29	13,328.78		Added Bank credit - \$5.33	13,328.78		
30	5,820.99				5,820.99	
	5,348.94					5,348.9
	12,261.59		Refund - \$0.02	12,261.59		
	550.00			550.00		
Totals Collections	\$ 5,417,569.93			\$ 5,336,691.12	\$ 54,495.76	\$ 26,383.0
Total Bank Deposit	\$ 5,417,569.93			\$ 5,417,569.93		
Land Transfer/PSN						
		L		-		
Refund	\$ (18,524.37)		PSN Check fees - \$16.50- for in	fo only, fees were	neid to PSN	-
Over	\$ (18,324.37)		101 III	o omy, ices were	p 10 1 513	-
Short	\$ 13.00		-			
Other adjustment	\$ -					
			1	1	·	I
NET TOTAL	\$ 5,399,058.56	J				
Submitted by:	Lina S. 1	Jeldon .	Date: 12-12-24			
Approved by:	1250	10 1 more [20]	- Date:			

G. Vehicle Refunds Over \$100

(3)							NCVT	S Pend	ing Refund r	eport							
1		REFUNDS OVER \$100.00 NOV, 23															
Payee Name	Primary Ox	vner Secondary Address 1 Owner	Address 3	Refund Type	Bill#	Plate Number	Status	Transaction	Refund Description	Refund Reason	Create Date	Authorization Date	Tox Jurisdiction	Levy Type	Change	loto (est Change	Total Change
CARR, TREVOR JUWAN	CARR, TREVOF JUWAN		CAMDEN, NC 27921	Proration	0067165825	KAP4313	AUTHORIZED	196329350	Refund Generated due to proration on Sill #0067155825-2022- 2022-0000-00	Tag Surrender	11/13/2023	11/15/2023 3:47:53 PM	1843	Tax	(\$110.07) (\$1.27)	\$0.00 (\$0,00 Refund	\$110.07) (\$1,27) \$111,34
MORRISSEY PROPERTY SERVICES LLC	MORRISS PROPER SERVICES	TY BRIDGE RD		Proration	0053874759	YA146020	AUTHORIZED	197090360	Refund Generated due to proration on Bill #0053874759-2022- 2022-0000-00	Surrender		12/1/2023 8:25:18 AM	2	Tax	(\$1,93)	Refund	(\$1.93)
VESTAL, CHRISTINE MARIE	VESTAL CHRISTIN MARGE	NE GUMBERRY RD	NC 27921	Proration	0066823505	TJH3263	AUTHORIZED	196470774	Refund Generated due to proration on Bill #0066823505-2022- 2022-0000-00	Tag Surrender	11/16/2023	11 <i>17</i> 21 <i>17</i> 2073 9:40:29 AM	1843 2	Tax Tax	(\$156.23) (\$1.80)	\$0,00 (\$0,00 Refund	\$156.23) (\$1.80) \$158.03
for a concession of the		2 / 1 2 mm	4					200000000000000000000000000000000000000									
	K.	isa 5 - ande ann, Tax Administrator Camden Cour	Wan				Date	12-	8-23								

- H. Senior Center General Purpose Funding FY 23-24 Herein incorporated by reference; on file in the County Administrative Office.
- I. Set Public Hearing for February 5, 2024 Application for Zoning Map Amendment

Brian Smith has requested a map amendment for approximately 10 acres from the Rural Residential (RR) and Neighborhood Residential (NR) zoning districts to only the Rural Residential (RR) zoning district. The 10 acres consist of an approximately 10-acre parcel located at the northwest corner of Upton Road and Seymour Drive. The parcel is located in Courthouse Core Village and Courthouse Township.

The first neighborhood meeting held on September 26, 2023 did not meet the Unified Development Ordinance requirements. The second neighborhood meeting was held on November 24, 2023. On January 17, 2024 the Planning Board meeting will be held.

The CAMA Land Use Plan was adopted by the Camden County Board of Commissioners on April 4, 2005. The proposed zoning change is inconsistent in that the CAMA Future Land Use Maps have the majority of property identified as Medium Density Residential and Low Density Residential. Conservation with a small area on the property is identified as Conservation. The most restrictive, Medium Density Residential, designated by a mixture of single-family dwelling types in relatively close proximity to core village. The district intended to restrict the encroachment of incompatible business uses in established residential areas.

The County's Comprehensive Future Land Use Map (Adopted 2012) identifies the parcel as Rural Residential District One to Two Acre lots of residential areas as a buffer between rural preservation areas and more intense development. The proposed zoning change is consistent.

J. Set Public Hearing for February 5, 2024 – Application for Text Amendment

Brian Smith has submitted a text amendment application. The proposed ordinance presents the requested text change to the Camden County Unified Development Ordinance (151.4.5). The request is necessary to permit a sawmill in the rural residential zoning district.

The request would add to Article 151.4 Use Regulations in the Common Accessory Use Table 4.5.4 an accessory use of Mobile/Portable or Stationary Sawmill permitted by use or by special use permit with specific standards outlined in section 151.4.5.5.V Standards for Specific Accessory Uses "Sawmill".

The Planning Board meeting is scheduled for January 17, 2024.

K. Set Public Hearing for February 5, 2024 – Application for Special Use Permit

Mr. Brian Smith has requested a Special Use Permit on a 10.1-acre parcel located on the Northwest corner of Seymour Drive and Upton Road with parcel ID 02-8934-02-56-8337.0000. The request is to permit use of a portable sawmill to manufacture wood products on site and then sell said products produced on the property.

Motion to approve the Consent Agenda as presented.

RESULT: PASSED [5-0]
MOVER: Troy Leary

AYES: Ross Munro, Troy Leary, Randy Krainiak, Sissy Aydlett, Tiffney White

Chair Munro noted that Public Hearings are set for the next meeting on February 5, 2024 at 7:00 PM.

ITEM 8. COUNTY MANAGER'S REPORT

County Manager Erin Burke included the following in her report:

- Minister's Advisory Council Meets monthly on the first Tuesday, Camden Methodist Church
- Library Grassroots Grant
- Updated report from the High School Steering Committee coming in February
- Mid-Year Budget Reviews

ITEM 9. COMMISSIONERS' REPORTS

Chair Munro

- Employee Training for Department Heads and Supervisors
- Volunteers Needed for Fire Departments and Meals on Wheels
- Requested Research on Property Tax Reduction for Seniors and Volunteer Fire Department Volunteers

Commissioner Aydlett

• NCACC District 1 Meeting – Camden County will host on January 22nd

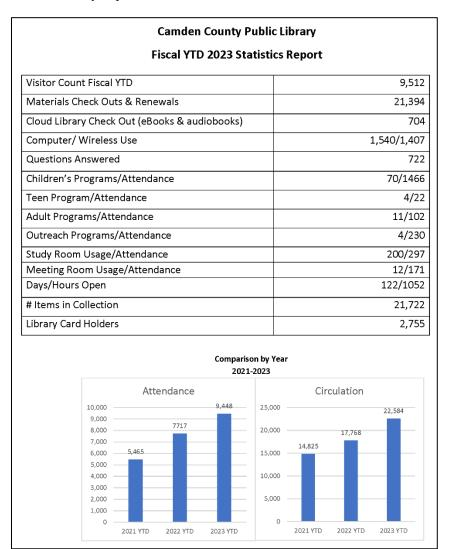
ITEM 10. INFORMATION, REPORTS & MINUTES FROM OTHER AGENCIES

A. Register of Deeds Report

DATE NC CHILDRENS NC DOM. STATE TRUST VIO. FUND REV. STAMPS	TOTAL \$ 1,492.	TC	_									Т		1		_		T			
TRUST		110		ROD		TATE	ST	ND	TO FUN	ΔII	IREMEN'	RF	UNTY	CO	ATE	ST	DOM.	NC	HILDRENS	NC C	DATE
11/02/23 \$ - \$ - \$ 249.90 \$ 260.10 \$ 6.44 \$ 40.21 \$ 37.20 \$ 346.15 11/03/23 \$ - \$ - \$ - \$ - \$ - \$ - \$ 2.80 \$ 16.46 \$ 24.80 \$ 142.95 11/03/23 \$ - \$ - \$ - \$ 499.53 \$ 457.47 \$ 5.04 \$ 31.09 \$ 31.00 \$ 266.87 11/07/23 \$ - \$ - \$ 499.53 \$ 457.47 \$ 5.04 \$ 31.09 \$ 31.00 \$ 266.87 11/07/23 \$ - \$ - \$ 6.86 \$ 7.14 \$ 2.70 \$ 15.76 \$ 24.80 \$ 136.74 11/08/23 \$ - \$ - \$ - \$ 220.50 \$ 229.50 \$ 2.32 \$ 14.42 \$ 18.60 \$ 103.83 11/09/23 \$ - \$ - \$ 220.50 \$ 229.50 \$ 2.32 \$ 14.42 \$ 18.60 \$ 119.46 11/13/23 \$ - \$ - \$ 916.79 \$ 954.21 \$ 6.89 \$ 40.46 \$ 68.20 \$ 343.46 11/15/23 \$ - \$ - \$ 916.79 \$ 954.21 \$ 6.89 \$ 40.46 \$ 68.20 \$ 343.46 11/16/23 \$ - \$ - \$ 196.00 \$ 204.00 \$ 2.04 \$ 12.06 \$ 18.60 \$ 103.30 11/17/23 \$ 5.00 \$ 30.00 \$ 18.60 \$ 507.96 \$ 5.10 \$ 27.82 \$ 37.20 \$ 234.88 11/12/23 \$ 1.00 \$ 60.00 \$ 377.79 \$ 392.1 \$ 6.48 \$ 27.02 \$ 24.80 \$ 237.70 11/21/23 \$ - \$ - \$ 614.50 \$ 535.50 \$ 5.57 \$ 3.201 \$ 55.80 \$ 277.62 11/22/23 \$ - \$ - \$ 614.50 \$ 535.50 \$ 5.57 \$ 3.201 \$ 55.80 \$ 277.02 \$ 226.60 11/22/23 \$ - \$ - \$ 514.50 \$ 535.50 \$ 5.57 \$ 3.201 \$ 55.80 \$ 277.62 11/22/23 \$ - \$ - \$ 514.50 \$ 535.50 \$ 5.57 \$ 3.201 \$ 55.80 \$ 277.02 \$ 226.60 11/22/23 \$ - \$ - \$ 514.50 \$ 535.50 \$ 5.57 \$ 3.201 \$ 55.80 \$ 277.62 11/22/23 \$ - \$ - \$ 514.50 \$ 535.50 \$ 5.57 \$ 3.201 \$ 55.80 \$ 277.62 11/22/23 \$ - \$ - \$ 514.50 \$ 535.50 \$ 5.57 \$ 3.201 \$ 55.80 \$ 277.62 11/22/23 \$ - \$ - \$ 514.50 \$ 535.50 \$ 535.50 \$ 5.57 \$ 320.00 \$ 50.80 \$ 277.20 \$ 226.80 \$ 277.20 \$ 226.80 \$ 277.20 \$ 226.80 \$ 277.20 \$ 226.80 \$ 277.20 \$ 226.80 \$ 277.20 \$ 226.80 \$ 277.20 \$ 226.80 \$ 277.20 \$ 226.80 \$ 277.20 \$ 226.80 \$ 277.20 \$ 226.80 \$ 277.20 \$ 226.80 \$ 277.20 \$ 226.80 \$ 277.20 \$ 226.80 \$ 277.20 \$ 226.80 \$ 277.20 \$ 226.80 \$ 277.20 \$ 22	\$ 1,492.	1_													V. STAMPS	RE	. FUND	VIC	ST	TRUS	
11/02/23 \$ - \$ - \$ 249.90 \$ 260.10 \$ 6.44 \$ 40.21 \$ 37.20 \$ 346.15 11/03/23 \$ - \$ - \$ - \$ - \$ - \$ - \$ 2.80 \$ 16.46 \$ 24.80 \$ 142.95 11/03/23 \$ - \$ - \$ - \$ 499.53 \$ 457.47 \$ 5.04 \$ 31.09 \$ 31.00 \$ 266.87 11/07/23 \$ - \$ - \$ 499.53 \$ 457.47 \$ 5.04 \$ 31.09 \$ 31.00 \$ 266.87 11/07/23 \$ - \$ - \$ 6.86 \$ 7.14 \$ 2.70 \$ 15.76 \$ 24.80 \$ 136.74 11/08/23 \$ - \$ - \$ - \$ 220.50 \$ 229.50 \$ 2.32 \$ 14.42 \$ 18.60 \$ 103.83 11/09/23 \$ - \$ - \$ 220.50 \$ 229.50 \$ 2.32 \$ 14.42 \$ 18.60 \$ 119.46 11/13/23 \$ - \$ - \$ 916.79 \$ 954.21 \$ 6.89 \$ 40.46 \$ 68.20 \$ 343.46 11/15/23 \$ - \$ - \$ 916.79 \$ 954.21 \$ 6.89 \$ 40.46 \$ 68.20 \$ 343.46 11/16/23 \$ - \$ - \$ 196.00 \$ 204.00 \$ 2.04 \$ 12.06 \$ 18.60 \$ 103.30 11/17/23 \$ 5.00 \$ 30.00 \$ 18.60 \$ 507.96 \$ 5.10 \$ 27.82 \$ 37.20 \$ 234.88 11/12/23 \$ 1.00 \$ 60.00 \$ 377.79 \$ 392.1 \$ 6.48 \$ 27.02 \$ 24.80 \$ 237.70 11/21/23 \$ - \$ - \$ 614.50 \$ 535.50 \$ 5.57 \$ 3.201 \$ 55.80 \$ 277.62 11/22/23 \$ - \$ - \$ 614.50 \$ 535.50 \$ 5.57 \$ 3.201 \$ 55.80 \$ 277.02 \$ 226.60 11/22/23 \$ - \$ - \$ 514.50 \$ 535.50 \$ 5.57 \$ 3.201 \$ 55.80 \$ 277.62 11/22/23 \$ - \$ - \$ 514.50 \$ 535.50 \$ 5.57 \$ 3.201 \$ 55.80 \$ 277.02 \$ 226.60 11/22/23 \$ - \$ - \$ 514.50 \$ 535.50 \$ 5.57 \$ 3.201 \$ 55.80 \$ 277.62 11/22/23 \$ - \$ - \$ 514.50 \$ 535.50 \$ 5.57 \$ 3.201 \$ 55.80 \$ 277.62 11/22/23 \$ - \$ - \$ 514.50 \$ 535.50 \$ 5.57 \$ 3.201 \$ 55.80 \$ 277.62 11/22/23 \$ - \$ - \$ 514.50 \$ 535.50 \$ 535.50 \$ 5.57 \$ 320.00 \$ 50.80 \$ 277.20 \$ 226.80 \$ 277.20 \$ 226.80 \$ 277.20 \$ 226.80 \$ 277.20 \$ 226.80 \$ 277.20 \$ 226.80 \$ 277.20 \$ 226.80 \$ 277.20 \$ 226.80 \$ 277.20 \$ 226.80 \$ 277.20 \$ 226.80 \$ 277.20 \$ 226.80 \$ 277.20 \$ 226.80 \$ 277.20 \$ 226.80 \$ 277.20 \$ 226.80 \$ 277.20 \$ 226.80 \$ 277.20 \$ 226.80 \$ 277.20 \$ 22	\$ 1,492.	-				FF 00	_		04.50		F 70		E04.00	4	E44 04			¢		•	11/01/23
11/03/23 \$ - \$ - \$ - \$ - \$ - \$ - \$ - \$ - \$ - \$		+ -						-		-											
11/08/23 \$ - \$ - \$ 439.53 \$ 457.47 \$ 5.04 \$ 31.09 \$ 31.00 \$ 826.87 \$ 11/07/23 \$ - \$ - \$ 6.86 \$ 7.14 \$ 2.70 \$ 15.76 \$ 24.80 \$ 136.74 \$ 11/08/23 \$ - \$ - \$ 6.86 \$ 7.14 \$ 2.70 \$ 15.76 \$ 24.80 \$ 136.74 \$ 11/08/23 \$ - \$ - \$ \$ - \$ \$ \$ 229.50 \$ 2.32 \$ 14.42 \$ 18.60 \$ 103.83 \$ 11/09/23 \$ - \$ - \$ \$ 220.50 \$ 229.50 \$ 2.32 \$ 14.42 \$ 18.60 \$ 119.46 \$ 11/13/23 \$ 5.00 \$ 30.00 \$ - \$ \$ \$ \$ \$ \$ \$ \$	\$ 940.												200.10		249.90						
11/07/23 \$ - \$ - \$ 6.86 \$ 7.14 \$ 2.70 \$ 15.76 \$ 24.80 \$ 136.74 11/08/23 \$ - \$ - \$ - \$ - \$ - \$ 2.05 \$ 12.12 \$ 18.60 \$ 138.74 11/08/23 \$ - \$ - \$ - \$ 20.50 \$ 2.32 \$ 14.42 \$ 18.60 \$ 119.46 11/13/23 \$ 5.00 \$ 30.00 \$ - \$ - \$ 3.15 \$ 16.49 \$ 12.40 \$ 142.96 11/14/23 \$ - \$ - \$ 916.79 \$ 954.21 \$ 6.89 \$ 40.45 \$ 68.20 \$ 343.46 11/15/23 \$ 5.00 \$ 30.00 \$ 1,502.83 \$ 1,564.17 \$ 7.34 \$ 38.81 \$ 74.40 \$ 333.85 11/16/23 \$ - \$ - \$ 196.00 \$ 204.00 \$ 2.04 \$ 12.06 \$ 18.60 \$ 103.30 11/17/23 \$ 5.00 \$ 30.00 \$ 488.04 \$ 507.96 \$ 5.10 \$ 27.82 \$ 37.20 \$ 234.81 11/16/23 \$ 10.00 \$ 60.00 \$ 377.79 \$ 393.21 \$ 5.48 \$ 27.02 \$ 24.80 \$ 237.70 11/21/23 \$ - \$ - \$ 514.50 \$ 535.50 \$ 5.57 \$ 32.01 \$ 55.80 \$ 277.62 11/21/23 \$ - \$ - \$ 514.50 \$ 33.00 \$ 5.50 \$ 37.20 \$ 248.68 11/20/23 \$ 5.00 \$ 30.00 \$ 143.26 \$ 139.74 \$ 5.40 \$ 29.80 \$ 37.20 \$ 248.68 11/20/23 \$ - \$ - \$ 514.50 \$ 535.50 \$ 5.57 \$ 32.01 \$ 55.80 \$ 277.62 11/21/23 \$ - \$ - \$ 514.50 \$ 336.74 \$ 5.40 \$ 29.80 \$ 37.20 \$ 248.68 11/20/23 \$ 5.00 \$ 30.00 \$ 143.26 \$ 139.74 \$ 5.40 \$ 29.80 \$ 37.20 \$ 248.68 11/20/23 \$ 5.00 \$ 30.00 \$ 144.80 \$ 139.74 \$ 5.40 \$ 29.80 \$ 37.20 \$ 248.68 11/20/23 \$ 5.00 \$ 30.00 \$ 134.26 \$ 139.74 \$ 5.40 \$ 29.80 \$ 37.20 \$ 248.68 11/20/23 \$ 5.00 \$ 30.00 \$ 144.80 \$ 139.74 \$ 5.40 \$ 29.80 \$ 37.20 \$ 248.68 11/20/23 \$ 5.00 \$ 30.00 \$ 144.80 \$ 139.74 \$ 5.40 \$ 29.80 \$ 37.20 \$ 248.68 11/20/23 \$ 5.00 \$ 30.00 \$ 134.26 \$ 139.74 \$ 5.40 \$ 29.80 \$ 37.20 \$ 248.60 \$ 29.80 \$ 37.20 \$ 248.60 \$ 29.80 \$ 37.20 \$ 248.60 \$ 29.80 \$ 37.20 \$ 248.60 \$ 29.80 \$ 37.20 \$ 248.60 \$ 29.80 \$ 37.20 \$ 248.60 \$ 29.80 \$ 37.20 \$ 248.60 \$ 29.80 \$ 37.20 \$ 248.60 \$ 29.80 \$ 37.20 \$ 248.60 \$ 29.80 \$ 37.20 \$ 248.60 \$ 29.80 \$ 37.20 \$ 248.60	\$ 187.	+-					•					-	457.47		430 E3						
11/08/23 \$ - \$ - \$ - \$ - \$ 20.50 \$ 12.12 \$ 18.60 \$ 103.83 \$ 11/09/23 \$ - \$ - \$ 220.50 \$ 229.50 \$ 2.32 \$ 14.42 \$ 18.60 \$ 103.83 \$ 11/09/23 \$ 5.00 \$ 30.00 \$ - \$ - \$ 3.15 \$ 16.40 \$ 12.40 \$ 18.60 \$ 119.46 \$ 11/13/23 \$ 5.00 \$ 30.00 \$ - \$ - \$ 3.15 \$ 16.40 \$ 12.40 \$ 18.60 \$ 119.46 \$ 11/14/23 \$ - \$ - \$ 916.79 \$ 954.21 \$ 6.89 \$ 40.45 \$ 68.20 \$ 343.46 \$ 11/15/23 \$ 5.00 \$ 30.00 \$ 1,502.83 \$ 1,664.17 \$ 7.34 \$ 38.81 \$ 7.40 \$ 333.85 \$ 11/16/23 \$ - \$ - \$ 198.00 \$ 204.00 \$ 2.04 \$ 12.06 \$ 18.60 \$ 103.30 \$ 11/17/23 \$ 5.00 \$ 30.00 \$ 488.04 \$ 507.96 \$ 5.10 \$ 27.82 \$ 37.20 \$ 224.88 \$ 27.70 \$ 11/12/23 \$ 10.00 \$ 60.00 \$ 377.79 \$ 393.21 \$ 5.48 \$ 27.02 \$ 24.80 \$ 237.70 \$ 11/12/23 \$ - \$ - \$ 514.50 \$ 535.50 \$ 5.57 \$ 32.01 \$ 55.80 \$ 277.62 \$ 11/12/23 \$ - \$ - \$ 514.50 \$ 535.50 \$ 5.57 \$ 32.01 \$ 55.80 \$ 277.00 \$ 11/12/23 \$ - \$ - \$ 514.50 \$ 535.50 \$ 5.57 \$ 32.01 \$ 55.80 \$ 277.20 \$ 11/12/23 \$ - \$ - \$ 514.50 \$ 535.50 \$ 5.57 \$ 32.01 \$ 55.80 \$ 277.20 \$ 224.88 \$ 277.20 \$ 224.80 \$ 227.70 \$ 11/12/23 \$ - \$ - \$ 514.50 \$ 535.50 \$ 5.57 \$ 32.01 \$ 55.80 \$ 277.20 \$ 224.80 \$ 227.70 \$ 11/12/23 \$ - \$ - \$ 514.50 \$ 535.50 \$ 5.57 \$ 32.01 \$ 55.80 \$ 277.20 \$ 224.80 \$ 227.70 \$ 11/12/23 \$ - \$ - \$ 514.50 \$ 535.50 \$ 5.57 \$ 32.01 \$ 55.80 \$ 277.20 \$ 224.80 \$ 227.70 \$ 224.80 \$ 227.70 \$ 224.80 \$ 227.70 \$ 224.80 \$ 227.70 \$ 224.80 \$ 227.70 \$ 224.80 \$ 227.70 \$ 224.80 \$ 227.70 \$	\$ 1,233.	+ *		-	-		-			-	-	<u> </u>		· ·		<u> </u>		-		-	
11/19/23 \$ - \$ - \$ 220.50 \$ 229.50 \$ 2.32 \$ 14.42 \$ 18.60 \$ 119.46 \$ 11/13/23 \$ 5.00 \$ 30.00 \$ - \$ \$ 3.15 \$ 16.49 \$ 12.40 \$ 142.96 \$ 11/14/23 \$ - \$ - \$ 916.79 \$ 954.21 \$ 6.89 \$ 40.46 \$ 68.20 \$ 343.46 \$ 11/16/23 \$ - \$ - \$ 916.79 \$ 954.21 \$ 6.89 \$ 40.46 \$ 68.20 \$ 343.46 \$ 11/16/23 \$ - \$ - \$ 196.00 \$ 204.00 \$ 2.04 \$ 12.06 \$ 18.60 \$ 19.30 \$ 11/16/23 \$ - \$ - \$ 196.00 \$ 204.00 \$ 2.04 \$ 12.06 \$ 18.60 \$ 19.30 \$ 11/16/23 \$ - \$ - \$ 196.00 \$ 204.00 \$ 2.04 \$ 12.06 \$ 18.60 \$ 103.30 \$ 11/16/23 \$ 10.00 \$ 60.00 \$ 377.79 \$ 393.21 \$ 5.48 \$ 27.70 \$ 234.88 \$ 11/20/23 \$ 10.00 \$ 60.00 \$ 377.79 \$ 393.21 \$ 5.48 \$ 27.70 \$ 24.80 \$ 237.70 \$ 11/21/23 \$ - \$ - \$ 614.50 \$ 535.50 \$ 5.57 \$ 32.01 \$ 55.80 \$ 277.62 \$ 11/22/23 \$ - \$ - \$ 614.50 \$ 535.50 \$ 5.57 \$ 3.201 \$ 55.80 \$ 277.62 \$ 11/22/23 \$ - \$ - \$ 614.50 \$ 139.74 \$ 5.40 \$ 29.80 \$ 37.20 \$ 282.6	\$ 194.	-			\rightarrow	-		-	-	·		-	7.14		0.00	· -				·	
11/13/23 \$ 5.00 \$ 30.00 \$ -\$ \$ -\$ \$ 3.15 \$ 16.49 \$ 12.40 \$ 142.96 11/14/23 \$ -\$ \$ 916.79 \$ 954.21 \$ 6.89 \$ 40.45 \$ 682.0 \$ 343.46 11/15/23 \$ 5.00 \$ 30.00 \$ 1,502.83 \$ 1,564.17 \$ 7.34 \$ 38.81 \$ 74.40 \$ 333.85 11/16/23 \$ -\$ \$ 196.00 \$ 204.00 \$ 2.04 \$ 12.06 \$ 18.60 \$ 103.30 11/17/23 \$ 5.00 \$ 30.00 \$ 488.04 \$ 507.96 \$ 5.10 \$ 27.82 \$ 37.20 \$ 234.85 11/20/23 \$ 10.00 \$ 60.00 \$ 377.79 \$ 393.21 \$ 5.48 \$ 27.02 \$ 24.80 \$ 237.70 11/21/23 \$ -\$ \$ 514.50 \$ 535.50 \$ 5.57 \$ 32.01 \$ 55.80 \$ 277.62 11/22/23 \$ -\$ \$ 544.50 \$ 364.65 \$ 366.89 \$ 37.20 \$ 24.85 11/27/23 \$ 5.00 \$ 30.00 \$ 134.26 \$ 139.74 \$ 5.40 \$ 29.80 \$ 37.20 \$ 242.60 11/27/23 \$ 5.00 \$ 30.00 \$ 134.26 \$ 139.74 \$ 5.40 \$ 29.80 \$ 37.20 \$ 225.60 11/27/23 \$ 5.00 \$ 30.00 \$ 134.26 \$ 139.74 \$ 5.40 \$ 29.80 \$ 37.20 \$ 252.60 11/27/23 \$ 5.00 \$ 30.00 \$ 134.26 \$ 139.74 \$ 5.40 \$ 29.80 \$ 37.20 \$ 252.60 11/27/23 \$ 5.00 \$ 30.00 \$ 134.26 \$ 139.74 \$ 5.40 \$ 29.80 \$ 37.20 \$ 252.60 11/27/23 \$ 5.00 \$ 30.00 \$ 134.26 \$ 139.74 \$ 5.40 \$ 29.80 \$ 37.20 \$ 252.60 11/27/23 \$ 5.00 \$ 30.00 \$ 134.26 \$ 139.74 \$ 5.40 \$ 29.80 \$ 37.20 \$ 252.60 11/27/23 \$ 5.00 \$ 30	\$ 136.																-				
11/14/23 \$	\$ 604.	-											229.50		220.50		-				
11/15/23 \$ 5.00 \$ 30.00 \$ 1,502.83 \$ 1,564.17 \$ 7.34 \$ 38.81 \$ 74.40 \$ 333.85 \$ 11/16/23 \$ - \$ - \$ 196.00 \$ 204.00 \$ 2.04 \$ 12.06 \$ 18.60 \$ 103.30 \$ 11/17/23 \$ 5.00 \$ 30.00 \$ 488.04 \$ 507.96 \$ 5.10 \$ 278.2 \$ 37.20 \$ 234.88 \$ 11/20/23 \$ 10.00 \$ 60.00 \$ 377.79 \$ 393.21 \$ 5.48 \$ 27.02 \$ 24.80 \$ 237.70 \$ 11/21/23 \$ - \$ - \$ 514.50 \$ 535.50 \$ 5.57 \$ 32.01 \$ 55.80 \$ 277.62 \$ 11/22/23 \$ - \$ - \$ 514.50 \$ 535.50 \$ 5.57 \$ 32.01 \$ 55.80 \$ 277.62 \$ 11/22/23 \$ - \$ - \$ 514.50 \$ 536.50 \$ 5.57 \$ 32.01 \$ 55.80 \$ 277.62 \$ 11/22/23 \$ 5.50 \$ 30.00 \$ 134.26 \$ 139.74 \$ 5.40 \$ 29.80 \$ 37.20 \$ 24.80 \$ 25.60	\$ 210.	-					-						-				30.00		5.00		
11/16/23 \$ - \$ \$ 196.00 \$ 204.00 \$ 2.04 \$ 12.06 \$ 18.60 \$ 103.30 \$ 11/17/23 \$ 5.00 \$ 30.00 \$ 488.04 \$ 507.96 \$ 5.10 \$ 27.82 \$ 37.20 \$ 234.88 \$ 11/20/23 \$ 10.00 \$ 60.00 \$ 377.79 \$ 393.21 \$ 5.48 \$ 27.02 \$ 24.80 \$ 237.70 \$ 11/21/23 \$ - \$ - \$ 514.50 \$ 535.50 \$ 5.57 \$ 32.01 \$ 55.80 \$ 277.62 \$ 11/22/23 \$ - \$ - \$ 514.50 \$ 38.00	\$ 2,330.	-										-					-	3			
11/17/23 \$ 5.00 \$ 30.00 \$ 488.04 \$ 507.96 \$ 5.10 \$ 27.82 \$ 37.20 \$ 234.88 11/20/23 \$ 10.00 \$ 60.00 \$ 377.79 \$ 393.21 \$ 5.48 \$ 27.02 \$ 24.80 \$ 237.70 11/21/23 \$ - \$ 514.50 \$ 535.50 \$ 5.57 \$ 32.01 \$ 5.60 \$ 277.62 11/22/23 \$ - \$ - \$ 14.69 \$ 14.685 \$ 14.685 \$ 37.20 \$ 146.85 11/27/23 \$ 5.00 \$ 30.00 \$ 134.26 \$ 139.74 \$ 5.40 \$ 29.80 \$ 37.20 \$ 252.60	\$ 3,556.	<u> </u>					•			-							30.00	3	5.00		
11/20/23 \$ 10.00 \$ 60.00 \$ 377.79 \$ 393.21 \$ 5.48 \$ 27.02 \$ 24.80 \$ 237.70 \$ 11/21/23 \$ - \$ \$ 514.50 \$ 535.50 \$ 5.57 \$ 32.01 \$ 55.80 \$ 277.62 \$ 11/22/23 \$ - \$ \$ \$ \$ \$ \$ \$ \$	\$ 536.						_									-	-				
11/21/23 \$ - \$ - \$ 514.50 \$ 535.50 \$ 5.57 \$ 32.01 \$ 55.80 \$ 277.62 \$ 11/22/23 \$ - \$ \$ - \$ 5 4.50 \$ 535.50 \$ 5.57 \$ 32.01 \$ 55.80 \$ 277.62 \$ 11/22/23 \$ - \$ 5 .00 \$ 146.85 \$ - \$ - \$ 5 .00 \$ 146.85 \$ 11/27/23 \$ 5.00 \$ 30.00 \$ 134.26 \$ 139.74 \$ 5.40 \$ 29.80 \$ 37.20 \$ 282.60	\$ 1,336.						-											7			
11/22/23 \$ - \$ - \$ - \$ - \$ 3.06 \$ 16.88 \$ 37.20 \$ 146.85 \$ 11/27/23 \$ 5.00 \$ 30.00 \$ 134.26 \$ 139.74 \$ 5.40 \$ 29.80 \$ 37.20 \$ 252.60	\$ 1,136.																				
11/27/23 \$ 5.00 \$ 30.00 \$ 134.26 \$ 139.74 \$ 5.40 \$ 29.80 \$ 37.20 \$ 252.60	\$ 1,421.0						_			-			535.50		514.50			+			
110000 0 01120 V 20200 V 3120 V 20200	\$ 204.0						_			-					-		-	-			
- 11/20/23 P	\$ 634.0	-								-					134.26						
11/29/23 \$ - \$ - \$ - \$ - \$ 0.78 \$ 3.88 \$ 12.40 \$ 24.04	\$ 53.0														-						
ψ 0.70 ψ 3.00 ψ 12.40 ψ 34.94	\$ 52.0									-		17	_		-						
11/30/23 \$ - \$ - \$ 570.85 \$ 594.15 \$ 2.22 \$ 12.61 \$ 24.80 \$ 108.37	\$ 1,313.0		108.37	\$ 10	0	24.80	\$	1	12.61	\$	2.22	\$	594.15	\$	5/0.85	Þ	-	Þ	-	Þ	11/30/23
TOTAL \$ 30.00 \$ 180.00 \$ 6,159.79 \$ 6,411.21 \$ 74.97 \$ 426.43 \$ 626.20 \$ 3,660.80	\$ - \$ 17,569,4	\$			_			_				-	0.444.04	<u> </u>	0.450.70	<u>_</u>	400.00	-	20.00		TOTAL

Ledger Report Fee Distribution
TAMMIE KRAUSS, REGISTER OF DEEDS
Camden, NC
Date Range From Wednesday, November 01, 2023 to Thursday, November 30, 2023 NC Children's Trust Fund NC Domestic Violence Fund \$180.00 State Revenue Stamp \$6,159.79 County Revenue Stamp \$6,411.21 Land Transfer Fee \$0.00 Floodolain Map Fund \$0.00 Supplemental Retirement \$74.97 ROD Automation Fund \$426.43 Dept Of Cultural Resources \$0.00 Vital Records Fund \$0.00 State General Fund \$0.00 State Treasurer Amount \$626.20 ROD General Fund \$3,660.80 Total Distribution For Period \$17,569.40 Cash Total \$3,510.00 Check Total \$258.00 Pay Account Total ACH Total \$13,262.00 Escrow Account Total \$0.00 \$0.00 Overpayment Total Total Deposit For Period \$17,569.40 Page 1 of 1 Report Generated at Thursday, November 30, 2023 4:35 PM

B. Library Report



<u>ITEM 11.</u>	OTHER MATTERS	
None.		
<u>ITEM 12.</u>	ADJOURN	
Motion to adj	journ.	
RESULT: MOVER: AYES:	PASSED [5-0] Tiffney White Ross Munro, Troy Leary, Ran	ndy Krainiak, Sissy Aydlett, Tiffney White
There being no	o further matters for discussion Chair	Munro adjourned the meeting at 7:51 PM.
		ATTEST:
Ross B. Munro	o, Chair	Karen M. Davis, Clerk

Camden County Board of Commissioners

Camden County Board of Commissioners