

Hurricane Matthew Overview Highlights as of 3 pm Friday 10/7

Minimal changes to the track of Matthew





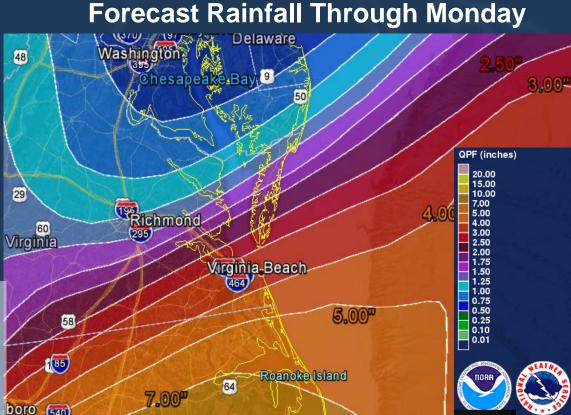
Heavy Rainfall & Flooding Threat

Up to 3" to 7" of rainfall still expected to affect SE VA and NE NC from Hurricane Matthew. *Local rainfall of 10" is possible across NE NC*. Rainfall will be heaviest Saturday afternoon into Saturday night.

Flooding is likely on Saturday in areas receiving heavy rain. Given recent heavy rains over the last 2 weeks flooding could develop quickly across NE NC and SE VA.


The Cashie River at Windsor will likely reach moderate flood levels by Sunday.

** A *Flood Warning* is in effect for the Cashie River at Windsor **





http://www.weather.gov/akq/RainandSnow



Increased Wind Threat


60 Salisbury ocean City 50 Louisa 23 Tappahannock 40 Hanover 24 Richmond Speed (MPH) 24 Farmville 35 Williamsburg Petersburg 23 24 Newport News Wakefield าก 30 South Hill Emporta Franklin 43 25 Elizabeth Cit Windsor 20

Peak Wind Gusts Sat Night into Sunday (MPH)

Onshore winds will persist through this weekend. Highest gusts, in the 40-45 mph range, will occur over coastal areas of SE VA and all of NE NC late Saturday Night into Sunday.

Due to the wet/soft soil and heavy rain forecast Saturday, gusty winds may result in downed trees and power lines Saturday Night and Sunday.





Coastal Flooding / High Surf

- Minor coastal flooding threat through Saturday due to persistent onshore flow.
- As winds increase Saturday Night into Sunday, expect some places to see Moderate coastal flooding.
- In addition, wave heights up to 14 feet will cause high surf and some beach erosion, especially beaches south of Cape Charles and along the lower Bay.

http://www.weather.gov/akq/CoastalFlooding







- NWS Wakefield http://weather.gov/akq
- Matthew Overview Page http://www.weather.gov/akq/Matthew
- National Hurricane Center http://www.hurricanes.gov/
- River Forecasts http://water.weather.gov/ahps2/index.php?wfo=akq
- Tides/Coastal Flooding http://www.weather.gov/akq/CoastalFlooding
- NWS Widget / Mobile Devices http://innovation.srh.noaa.gov/NWSwidget/